

basic education

Department: Basic Education **REPUBLIC OF SOUTH AFRICA**

NATIONAL SENIOR CERTIFICATE

GRADE 12

GEOGRAPHY P2 EXEMPLAR 2014

MARKS: 75

TIME: 1¹/₂ hours

NAME:

GRADE/CLASS:

MARK SCORED	Q1	Q2	Q3	Q4	TOTAL
MARKER					
SENIOR MARKER					
CHIEF MARKER					
MODERATOR					
TOTAL	15	20	25	15	75

This question paper consists of 12 pages and 1 page for rough work and calculations.

Copyright reserved

Please turn over

RESOURCE MATERIAL

- 1. An extract from topographical map 3424BB HUMANSDORP
- 2. Orthophoto map 3424BB 1 HUMANSDORP
- 3. **NOTE:** The resource material must be collected by schools for their own use.

INSTRUCTIONS AND INFORMATION

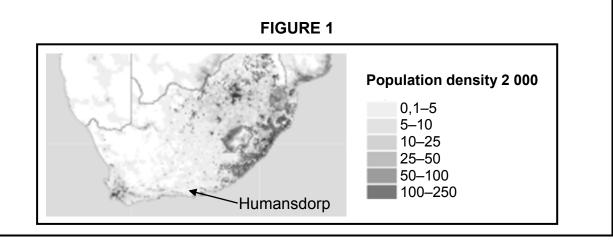
- 1. Write your name and class/grade in the spaces on the cover page.
- 2. Answer ALL the questions in the spaces provided in this question paper.
- 3. You are supplied with a 1:50 000 topographical map 3424BB of HUMANSDORP and an orthophoto map of a part of the mapped area.
- 4. You must hand the topographical map and the orthophoto map to the invigilator at the end of this examination session.
- 5. You must use the blank page at the back of this question paper for all rough work and calculations. Do NOT detach this page from the question paper.
- 6. Show ALL calculations and formulae, where applicable. Marks will be allocated for these.
- 7. You may use a non-programmable calculator.
- 8. The following English terms and their Afrikaans translations are shown on the topographical map:

ENGLISH

Brick works Caravan park Diggings Golf course River River mouth Sewage works Wetland

AFRIKAANS

Steenmakery Karavaanpark Uitgrawings Gholfbaan Rivier Riviermond Rioolwerke Vlei Humansdorp is a small town in the Eastern Cape with a population of around 35 000. This town is the centre of the Cacadu municipal district's industry and farming. It is also considered the gateway to the coastal town of Jeffreys Bay, which is 16 kilometres away. Humansdorp is a 50-minute drive away from Port Elizabeth. It is eco-friendly and maintains its small-town charm with various hiking trails and forest walks.



QUESTION 1: MULTIPLE-CHOICE QUESTIONS

The questions below are based on the $1:50\ 000$ topographical map 3424BB HUMANSDORP as well as the orthophoto map of a part of the mapped area. Various options are provided as possible answers to the following questions. Choose the answer and write only the letter (A–D) in the block next to the question.

- 1.1 The scale of the topographical map is ... than the scale of the orthophoto map.
 - A 10 times larger
 - B 5 times larger
 - C 5 times smaller
 - D 10 times smaller

1.2 The town of Jeffreys Bay is a/an ...

- A recreational town.
- B industrial town.
- C educational town.
- D gap town.
- 1.3 The shape of the town of Humansdorp is ...
 - A circular.
 - B linear.
 - C T-shaped.
 - D Y-shaped.

Geography/P2

1.4

Wavecrest in block **B11** has a/an ... street pattern.

	A B C D	grid planned irregular radial unplanned irregular	
1.5	The r	major primary activity visible in the mapped area is	
	A B C D	fishing. mining. forestry. crop farming.	
1.6	The map i	general flow direction of the river in block D8 on the topograph is	ical
	A B C D	southerly. northerly. easterly. north-westerly.	
1.7	Prima	ary activities are limited at X owing to	
	A B C D	a lack of transport. non-perennial streams. marshes. distance from markets.	
1.8	The f	feature found at P in block B11 is a …	
	A B C D	sand island. sandy beach. bay. coastal rock.	
1.9	The p	province that Humansdorp is located in is (the)	
	A B C D	Western Cape. Eastern Cape. KwaZulu-Natal. North West.	
1.10	The f	feature labelled 1 on the orthophoto map is …	
	A B C D	diggings. a dry pan. perennial water. sewage works.	
Copyrig	ht reser	rved Please tu	rn over

- 1.11 The slope formed between **5** and **6** on the orthophoto map is a/an ... slope.
 - A concave
 - B terraced
 - C convex
 - D even
- 1.12 The natural feature marked **5–6** on the orthophoto map is a ...
 - A saddle.
 - B hill.
 - C ridge.
 - D valley.
- 1.13 The index number of the map sheet northeast of Humansdorp is ...
 - A 3424BB.
 - B 3324DC.
 - C 3424DD.
 - D 3325CC.
- 1.14 The grid reference/coordinates/position of trigonometrical station 140 in block **B3** is ...
 - A 34°01'20"S 24°47'44"E/34°01,3S 24°47,7E.
 - B 34°02'40"S 24°48'16"E/34°02,7S 24°48,3E.
 - C 34°01'20"E 24°47'44"S/34°01,3E 24°47,7S.
 - D 34°02'40"E 24°48'16"S/34°02,7E 24°48,3S.
- 1.15 The city/town located 68 km from the mapped area is ...
 - A Clarkson.
 - B Port Elizabeth.
 - C Hankey.
 - D Plettenberg Bay.

[15]

(15 x 1)

QUESTION 2: MAP CALCULATIONS AND TECHNIQUES

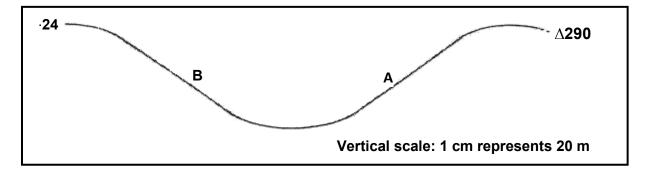
2.1 Calculate the straight-line distance, in kilometres, between trigonometrical station 294 in block **F1** and trigonometrical station 94 in block **E1**. Show ALL calculations.

(3 x 1) (3) 2.2 Determine the present magnetic bearing of trigonometrical station 290 in block F8 from trigonometrical station 292 in block D9. Formula: **Present** magnetic bearing = true bearing + present magnetic declination (6 x 1) (6)

2.3 Calculate the average gradient between trigonometrical station 290 in block **F8** and trigonometrical station 292 in block **D9**. Show ALL calculations.

ormula :	Gradient = <u>vertical interval</u> horisontal equivalent	
		(6 x 1)

2.4 Refer to the cross-section from spot height 24 in block **F7** to trigonometrical station number 290 in block **F8** below and answer the questions that follow.



- 2.4.1 If you stand at **A**, will you be able to see a person at **B**?
 - _____(1 x 1) (1)
- 2.4.2 Give ONE reason for your answer to QUESTION 2.4.1.
- (1 x 1) (1)


2.4.3 Calculate the vertical exaggeration of the cross-section. Show ALL calculations.

Formula:	Vertical exaggeration =	vertical scale	
i onnula.	Vertical		horisontal scale

(3) **[20]**

QUESTION 3: APPLICATION AND INTERPRETATION

- 3.1 Refer to points **3** and **4** on the orthophoto map.
 - 3.1.1 Name the landform that is found between points **3** and **4** on the orthophoto map.
 - (1×1) (1)
 - 3.1.2 Name the type of wind that will occur at this landform during the night.
 - (1×2) (2)
 - 3.1.3 Draw a simple, labelled free-hand cross-section to show the wind identified in QUESTION 3.1.2.



(1 x 2) (2)

3.2 In which stage of development is Krom River in block **I5**? Give a reason for your answer.

Stage: Reason: (1 + 2) (3)

3.3 Give a possible explanation why so many marshes developed in the mapped area.

 (1×2) (2)

3.4 Study the table below showing the average annual midday temperatures for areas **5** and **11** on the orthophoto map and answer the question that follows.


Area 11	Area 5
24,5 °C	19 °C

Area **11** has a higher average temperature than area **5**. Give ONE possible reason for this difference in temperature.

(1 x 2) (2) 3.5 Find residential area 12 on the orthophoto map. Also refer to the topographical map. Is residential area 12 a high- or low-income residential area? Give a reason for your answer. Income area: Reason: (1 + 2)(3) 3.6 State whether zone **10** on the orthophoto map is a light or heavy industrial area. Give a reason for your answer. Type of industrial area: Reason: (1 + 2) (3) 3.7 Jeffreys Bay has a roughly linear shape. Explain why this is the case. (2 x 2) (4) 3.8 Refer to FIGURE 1 on page 3. Is FIGURE 1 a political or thematic map? Give a reason for your answer. Type of map: ______ Reason: _____ (1 + 2) (3) [25]

QUESTION 4: GEOGRAPHICAL INFORMATION SYSTEMS (GIS)

4.1 Refer to the images below illustrating spatial resolution and answer the questions that follow.



4.1.1 Define the term *spatial resolution*.

		_(1 x 1) (
4.1.2	Which image, A or B , has a better spatial resolution? reason for your answer.	Give a
	Image:	
	Reason:	
		_ (1 + 2) (
0	plays an important role in flood prevention at Kleinriviermon uth) in block I6 .	d (Klein
4.2.1	Define the term <i>buffering</i> .	

(1 x 1) (1)

4.2

4.2.2	You want to build a holiday resort near Kromr River mouth), but you are concerned about flooding. Explain how you could use buffering to this problem.	the Krom River assist you with
		(1 x 2)
Refer to	block E7 on the topographical map.	
4.3.1	Identify the following in block E7:	
	(a) A point feature:	(1 x 1
	(b) A line feature:	(1 x 1
	(c) An area/polygon feature:	
		(1 x 1
Humans	e asked to do a paper GIS to determine the dorp. Name the main data layer you would use in y a reason for your answer.	
Main lay	er:	
Reason:		
		(1 + 2
	why data manipulation is important in a GIS.	
Explain \		
Explain v		
Explain v		
Explain v		(1 x 2)

ROUGH WORK AND CALCULATIONS